#### TRINITY COUNTY

### **APRIL 28, 2024, LOCAL DISASTER**

# PENDING LOCATIONS FOR: DEBRIS REMOVAL, TEMPORARY STAGING AND REDUCTION SITE AND FINAL DISPOSAL SITE

&

DISASTER DEBRIS MONITORING AND CONSULTING SERVICES

\*\*\*\*\*\*\*\*\*\*

COMMISSIONERS COURT WILL VOTE ON ACTION REQUIRED ON JULY 23, 2024

A 229 Fair Loop, Groveton, TX 75845 - TEMP SITE

B 166 Deer Run Rd, Trinity, TX 75862 - PROPERTY

13 min , 13.8 miles Light traffic Via TX-94 · Local roads

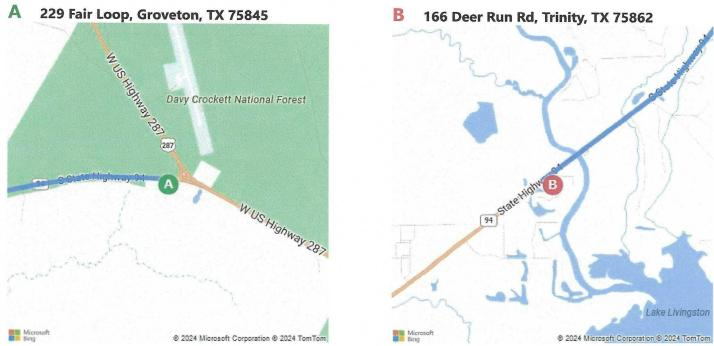
			The state of the s
***************************************			

A 229 Fair Loop, Groveton, TX 75845

个	1.	Head <b>west</b> on <b>Fair Loop</b> toward Ringo Rd  • <i>Unpaved Road</i>	203 ft
		Turn right onto Ringo Rd, then immediately turn left onto TX-94 / S	
4	2.	State Highway 94	13.7 mi, 13 min
		Unpaved Road	
4	3.	Turn left onto Deer Run Rd	344 ft
		Arrive at <b>Deer Run Rd</b>	
	4.	The last intersection before your destination is TX-94 / State Highway 94	
		If you reach Deer trail, you've gone too far	

B 166 Deer Run Rd, Trinity, TX 75862





These directions are subject to the Microsoft® Service Agreement and are for informational purposes only. No guarantee is made regarding their completeness or accuracy. Construction projects, traffic, or other events may cause actual conditions to differ from these results. Map and traffic data © 2024 TomTom.

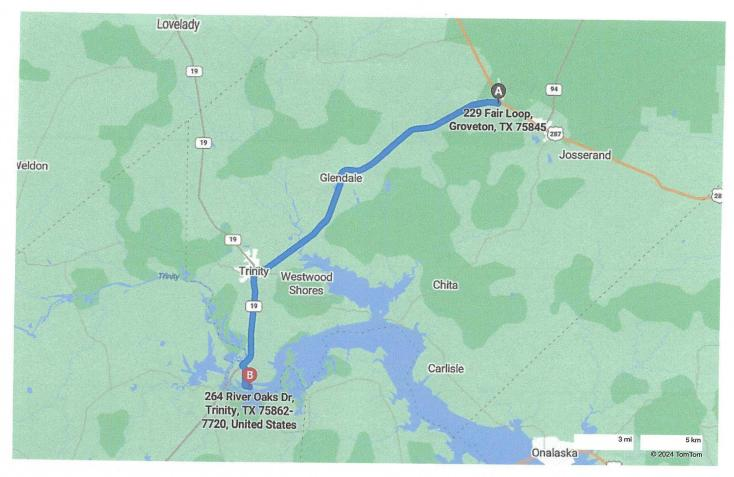
229 Fair Loop, Groveton, TX 75845 - TEMP SITE A B 264 River Oaks Dr, Trinity, TX 75862-7720, United States - PRUPERTY

26 min , 22.8 miles Light traffic Via TX-94, TX-19 · Local roads

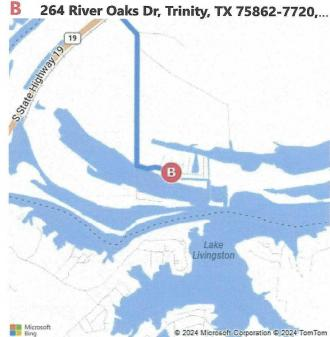
### 229

1	1.	Head <b>west</b> on <b>Fair Loop</b> toward Ringo Rd  • Unpaved Road	207 ft
ГÞ	2.	Turn <b>right</b> onto <b>Ringo Rd</b> , then immediately turn <b>left</b> onto <b>TX-94 / S State Highway 94</b> * Unpaved Road	16.4 mi, 16 min
4	3.	Turn left onto TX-19 / Robb Dr	5.1 mi
4	4.	Turn left onto Doug Bell Rd	1.1 mi
4	5.	Turn left onto River Oak Dr	0.2 mi
		Arrive at <b>River Oak Dr</b> on the right	
	6.	The last intersection before your destination is Red Oak Dr	
		If you reach White Oak Dr, you've gone too far	

B 264 River Oaks Dr, Trinity, TX 75862-7720, United States







These directions are subject to the Microsoft® Service Agreement and are for informational purposes only. No guarantee is made regarding their completeness or accuracy. Construction projects, traffic, or other events may cause actual conditions to differ from these results. Map and traffic data © 2024 TomTom.

229 Fair Loop, Groveton, TX 75845 - TEMPORARY STAGING SITE A 2785 FM-942, Livingston, TX 77351 - FINAL DISPOSAL SITE B

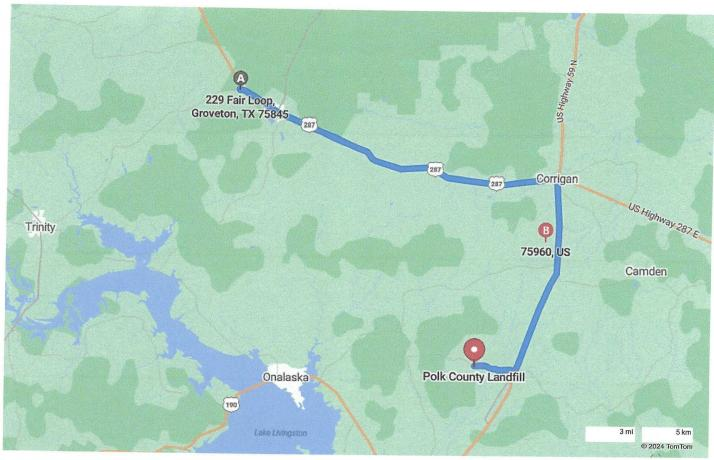
37 min , 36.9 miles Light traffic Via US-287 S, US-59 S · Unpaved roads

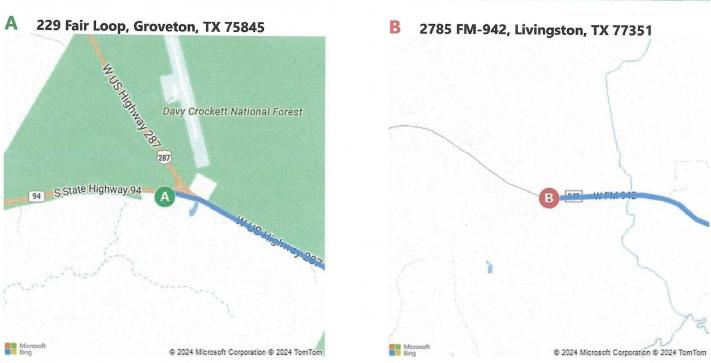
229 Fair Loop, Groveton, TX 75845			
229 Fair Loop, Groveton, TV 75945			
229 Fair Loop, Groveton, TV 75845			
229 Fair Loop, Groveton, TV 75945			
229 Fair Loop, Groveton, TV 75945			
229 Fair Loop, Groveton, TV 75945			
229 Fair Loop, Groveton, TV 75945			
229 Fair Loop, Groveton, TV 75845			
229 Fair Loop, Groveton, TV 75945			
229 Fair Loop, Groveton, TV 75945			
229 Fair Loop, Groveton, TV 75945			i i
229 Fair Loop, Groveton, TV 75945			
229 Fair Loop, Groveton, TV 75945			
229 Fair Loop, Groveton, TV 75945			
229 Fair Loop, Graveton, TV 75945			
229 Fair Loop, Groveton, TV 75945			
229 Fair Loop, Graveton, TV 75945			1
229 Fair Loop, Groveton, TV 75945			
229 Fair Loop, Groveton, TV 75945			
229 Fair Loop, Groveton, TV 75945			
229 Fair Loop, Groveton, TV 75945			1
229 Fair Loop, Groveton, TV 75945		And the second s	
229 Fair Loop, Graveton, TV 75945			And the second s
229 Fair Loon Groveton TV 75045	220 - 1 -		
	2/4 Fair Loon Groveton	n TY 758/15	

## A

个	1.	Head <b>west</b> on <b>Fair Loop</b> toward Ringo Rd  • <i>Unpaved Road</i>	203 ft
Ь	2.	Turn <b>right</b> onto <b>Ringo Rd</b> , then immediately turn <b>right</b> onto <b>TX-94 / S State Highway 94</b> • <i>Unpaved Road</i>	427 ft
1	3.	Continue on US-287 S / TX-94 / W US Highway 287  Moderate congestion	21.5 mi, 21 min
b	4.	Turn <b>right</b> onto <b>US-59 S / S Home St</b> Pass Sunoco in 5.8 mi	12.7 mi, 12 min
Þ	5.	Turn <b>right</b> onto <b>W FM 942 / FM-942</b> On The Road Chevron on the corner	2.6 mi
		Arrive at <b>W FM 942 / FM-942</b>	
	6.	The last intersection before your destination is Martin Luther King  If you reach Beaver Hill Rd, you've gone too far	

B 2785 FM-942, Livingston, TX 77351





These directions are subject to the Microsoft® Service Agreement and are for informational purposes only. No guarantee is made regarding their completeness or accuracy. Construction projects, traffic, or other events may cause actual conditions to differ from these results. Map and traffic data © 2024 TomTom.